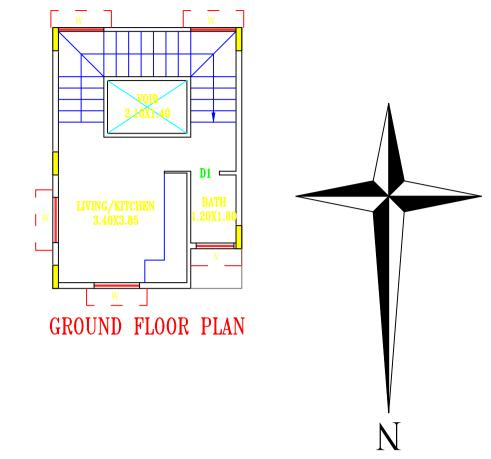
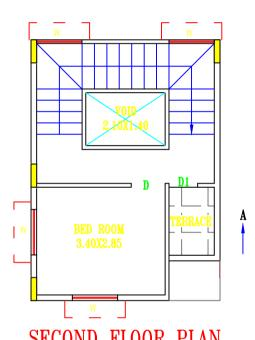
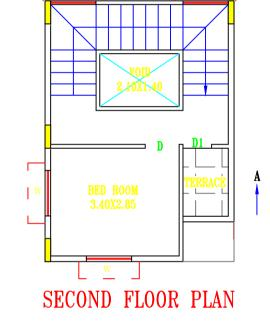
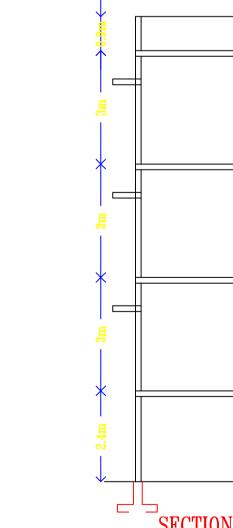


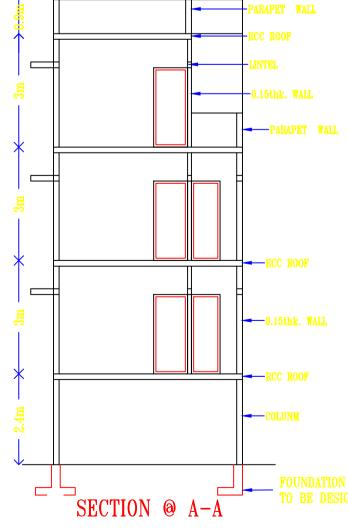
FIRST FLOOR PLAN

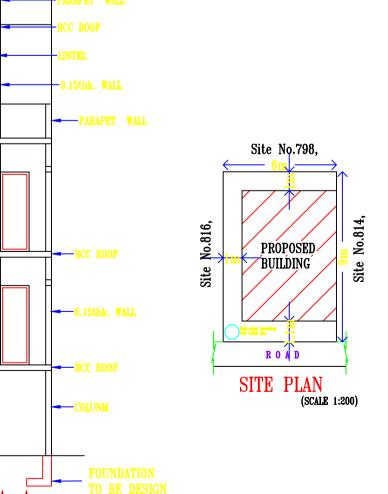












FAR &Tenement Details

No. of Same | Total Built Up | Deductions (Area in Sq.mt.) | Area

8.82

8.82

Parking

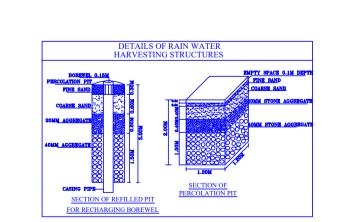
27.80

27.80

Resi.

87.79

PLAN FOR PROPOSED RESIDENTIAL BUILDING AT SITE NO.815, 10th BLOCK ARKAVATHI LAYOUT, (Sy.No.47/8,DASARAHALLI) WARD NO.06, BANGALORE,



Block USE/SUBUSE Details

ELEVATION

Block Name	Block Use	Block SubUse	Block Structure	Block Land Us Category	
RAMAN (P)	Residential	Plotted Resi development	Bldg upto 11.5 mt. Ht.	R	

Approval Condition:

This Plan Sanction is issued subject to the following conditions:

1. Sanction is accorded for the Residential Building at 815, No.815, 10th Block Arkavathi Layout, (Sy No.47/8, Dasarahalli), Bangalore.

a).Consist of 1Stilt + 1Ground + 2 only. 2. Sanction is accorded for Residential use only. The use of the building shall not be deviated to any

3.27.80 area reserved for car parking shall not be converted for any other purpose.4.Development charges towards increasing the capacity of water supply, sanitary and power main

has to be paid to BWSSB and BESCOM if any.

5. Necessary ducts for running telephone cables, cubicles at ground level for postal services & space for dumping garbage within the premises shall be provided. 6. The applicant shall INSURE all workmen involved in the construction work against any accident

/ untoward incidents arising during the time of construction. 7. The applicant shall not stock any building materials / debris on footpath or on roads or on drains.

The debris shall be removed and transported to near by dumping yard. 8. The applicant shall maintain during construction such barricading as considered necessary to prevent dust, debris & other materials endangering the safety of people / structures etc. in

& around the site.

9. The applicant shall plant at least two trees in the premises. 10.Permission shall be obtained from forest department for cutting trees before the commencement

11.License and approved plans shall be posted in a conspicuous place of the licensed premises. The building license and the copies of sanctioned plans with specifications shall be mounted on a frame and displayed and they shall be made available during inspections. 12.If any owner / builder contravenes the provisions of Building Bye-laws and rules in force, the Architect / Engineer / Supervisor will be informed by the Authority in the first instance, warned in the second instance and cancel the registration if the same is repeated for the third time. 13.Technical personnel, applicant or owner as the case may be shall strictly adhere to the duties and responsibilities specified in Schedule - IV (Bye-law No. 3.6) under sub section IV-8 (e) to (k). 14. The building shall be constructed under the supervision of a registered structural engineer. 15.On completion of foundation or footings before erection of walls on the foundation and in the case of columnar structure before erecting the columns "COMMENCEMENT CERTIFICATE" shall be obtained. 16.Drinking water supplied by BWSSB should not be used for the construction activity of the building. 17. The applicant shall ensure that the Rain Water Harvesting Structures are provided & maintained in good repair for storage of water for non potable purposes or recharge of ground water at all times

having a minimum total capacity mentioned in the Bye-law 32(a). 18.If any owner / builder contravenes the provisions of Building Bye-laws and rules in force, the authority will inform the same to the concerned registered Architect / Engineers / Supervisor in the first instance, warn in the second instance and cancel the registration of the professional if the same is repeated for the third time.

materially and structurally deviate the construction from the sanctioned plan, without previous approval of the authority. They shall explain to the owner s about the risk involved in contravention of the provisions of the Act, Rules, Bye-laws, Zoning Regulations, Standing Orders and Policy Orders of

20.In case of any false information, misrepresentation of facts, or pending court cases, the plan sanction is deemed cancelled.

SCALE: 1:100

FLOOR Name UnitBUA Type UnitBUA Area Carpet Area No. of Rooms No. of Tenement

87.80

Total FAR Area (Sq.mt.)

0.00

47.72

UnitBUA Table for Block :RAMAN (P)

GROUND SPLIT U 01 FLAT
FIRST FLOOR PLAN SPLIT U 01 FLAT

SPLIT U 01 FLAT

19. The Builder / Contractor / Professional responsible for supervision of work shall not shall not

Special Condition as per Labour Department of Government of Karnataka vide ADDENDUM (HosadaagiHoodike) Letter No. LD/95/LET/2013, dated: 01-04-2013:

1.Registration of

Applicant / Builder / Owner / Contractor and the construction workers working in the construction site with the "Karnataka Building and Other Construction workers Welfare

2.The Applicant / Builder / Owner / Contractor should submit the Registration of establishment and list of construction workers engaged at the time of issue of Commencement Certificate. A copy of the same shall also be submitted to the concerned local Engineer in order to inspect the establishment and ensure the registration of establishment and workers working at construction site or work place. 3. The Applicant / Builder / Owner / Contractor shall also inform the changes if any of the list of workers engaged by him.

4.At any point of time No Applicant / Builder / Owner / Contractor shall engage a construction worker in his site or work place who is not registered with the "Karnataka Building and Other Construction workers Welfare Board".

1. Accommodation shall be provided for setting up of schools for imparting education to the children o f construction workers in the labour camps / construction sites. 2.List of children of workers shall be furnished by the builder / contractor to the Labour Department

which is mandatory. 3. Employment of child labour in the construction activities strictly prohibited. 4. Obtaining NOC from the Labour Department before commencing the construction work is a must. 5.BBMP will not be responsible for any dispute that may arise in respect of property in question. 6.In case if the documents submitted in respect of property in question is found to be false or fabricated, the plan sanctioned stands cancelled automatically and legal action will be initiated.

ADEA STATEMENT (DDMD)	VERSION NO.: 1.0.11	
AREA STATEMENT (BBMP)	VERSION DATE: 01/11/2018	
PROJECT DETAIL:		
Authority: BBMP	Plot Use: Residential	
Inward_No: BBMP/Ad.Com./YLK/1274/19-20	Plot SubUse: Plotted Resi development	
Application Type: Suvarna Parvangi	Land Use Zone: Residential (Main)	
Proposal Type: Building Permission	Plot/Sub Plot No.: 815	
Nature of Sanction: New	City Survey No.: 815	
Location: Ring-III	Khata No. (As per Khata Extract): 815	
Building Line Specified as per Z.R: NA	Locality / Street of the property: No.815,10th E No.47/8,Dasarahalli)	Block Arkavathi Layout,(Sy
Zone: Yelahanka		
Ward: Ward-006		
Planning District: 309-Tanisandra		
AREA DETAILS:		SQ.MT.
AREA OF PLOT (Minimum)	(A)	54.00
NET AREA OF PLOT	(A-Deductions)	54.00
COVERAGE CHECK		
Permissible Coverage area (7	5.00 %)	40.50
Proposed Coverage Area (63.	25 %)	34.15
Achieved Net coverage area (63.25 %)	34.15
Balance coverage area left (1	1.76 %)	6.35
FAR CHECK	·	
Permissible F.A.R. as per zon	ing regulation 2015 (1.75)	94.50
Additional F.A.R within Ring I	and II (for amalgamated plot -)	0.00
Allowable TDR Area (60% of I	Perm.FAR)	0.00
Premium FAR for Plot within In	mpact Zone (-)	0.00
Total Perm. FAR area (1.75)		94.50
Residential FAR (93.25%)		87.80
Proposed FAR Area	94.16	
Achieved Net FAR Area (1.74	94.16	
Balance FAR Area (0.01)	0.34	
BUILT UP AREA CHECK	·	
Proposed BuiltUp Area		130.77
Achieved BuiltUp Area	130.77	

Approval Date: 03/19/2020 5:00:31 PM

Payment Details

Sr No.	Challan Number	Receipt Number	Amount (INR)	Payment Mode	Transaction Number	Payment Date	Remark
1	BBMP/47529/CH/19-20	BBMP/47529/CH/19-20	588	Online	10047343619	03/18/2020 4:15:10 PM	-
	No.	Head			Amount (INR)	Remark	
	1	Scrutiny Fee			588	-	

Required Parking(Table 7a)

Block Name Type	Type	SubUse	Area (Sq.mt.)	Units		Car		
	туре			Reqd.	Prop.	Reqd./Unit	Reqd.	Prop.
RAMAN (P)	Residential	Plotted Resi development	50 - 225	1	-	1	1	,
	Total :		-	-	-		1	1

Parking Check (Table 7b)

Vehicle Type	Re	eqd.	Achieved		
	No.	Area (Sq.mt.)	No.	Area (Sq.mt.)	
Car	1 13.75		1	13.75	
Total Car	1 13.75		1	13.75	
TwoWheeler	- 13.75		0	0.00	
Other Parking	-	-	-	14.05	
Total		27.50	27.8		

Block :RAMAN (P)

COLOR INDEX PLOT BOUNDARY ABUTTING ROAD

EXISTING (To be retained)

EXISTING (To be demolished)

PROPOSED WORK (COVERAGE AREA)

Floor Name	Total Built Up	Deductions (Area in Sq.mt.)		Proposed FAR Area (Sq.mt.)	Total FAR Area	Tnmt (No.)
	Area (Sq.mt.)	Void	Parking	Resi.	(Sq.mt.)	
Second Floor	30.45	2.94	0.00	27.51	27.51	00
First Floor	33.08	2.94	0.00	30.14	30.14	00
Ground Floor	33.08	2.94	0.00	30.14	30.14	01
Stilt Floor	34.16	0.00	27.80	0.00	6.36	00
Total:	130.77	8.82	27.80	87.79	94.15	01
Total Number of Same Blocks	1					
Total:	130.77	8.82	27.80	87.79	94.15	01

The plans are approved in accordance with the acceptance for approval by the Assistant Director of town planning (YELAHANKA) on date:19/03/2020 vide lp number: BBMP/Ad.Com./YLK/1274/19-20 _ subject to terms and conditions laid down along with this building plan approval. Validity of this approval is two years from the date of issue.

ASSISTANT DIRECTOR OF TOWN PLANNING (YELAHANKA)

BHRUHAT BENGALURU MAHANAGARA PALIKE

OWNER / GPA HOLDER'S SIGNATURE

OWNER'S ADDRESS WITH ID NUMBER & CONTACT NUMBER : Raman.P No.815,10th Block Arkavathi Layout,(Sy No.47/8,Dasarahalli) No.815,10th Block Arkavathi Layout,(Sy No.47/8,Dasarahalli)

e. Fur.

ARCHITECT/ENGINEER /SUPERVISOR 'S SIGNATURE Harinag.S.P #66, Dharmaraja Koil Street, Shivajinagar. #66, Dharmaraja Koil Street , Shivajinagar. BCC/BL-3.6/E:3384:09-10

PROJECT TITLE: PLAN FOR PROPOSED RESIDENTIAL BUILDING AT NO.815,10th BLOCK ARKAVATHI LAYOUT(Sy No.47/8, Dasarahalli), WARD NO.6, BANGALORE

DRAWING TITLE: 962897585-18-03-2020 06-06-38\$_\$20X30

S G F S(BDA) SHEET NO: 1

ISO_A1_(841.00_x_594.00_MM)